



Purpose

To issue a Development Permit for the form and character for a townhouse development.



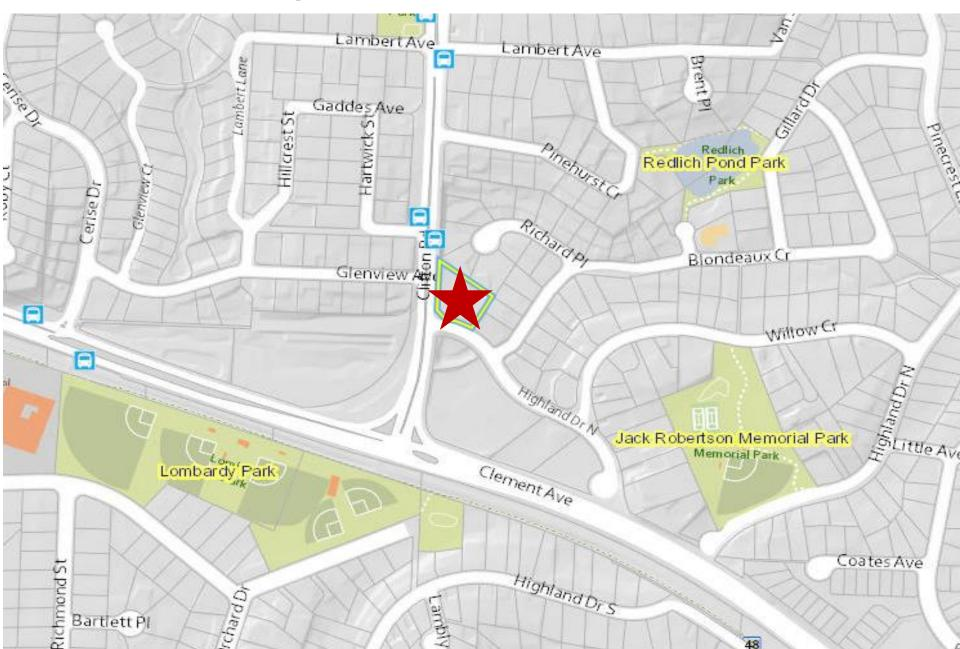
Development Process





kelowna.ca

Context Map



Subject Property Map







Technical Details

MF2 – Townhouse Housing zone

▶ 17 units

- 12 Two Bedrooms
- ▶ 5 Three Bedrooms
- 3 storeys in height
- 28 parking stalls
- ▶ 17 large trees



Site Plan





Elevation – South



Elevation – North



Elevation – West



Elevation – East



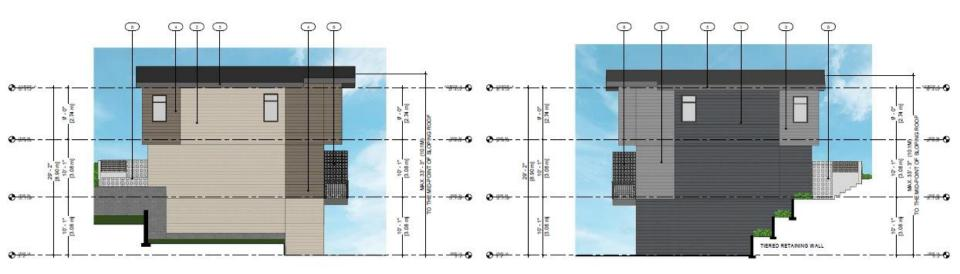
Elevation – East

Elevation – West



Elevation – South

Elevation – North



Elevation-West



Elevation – East

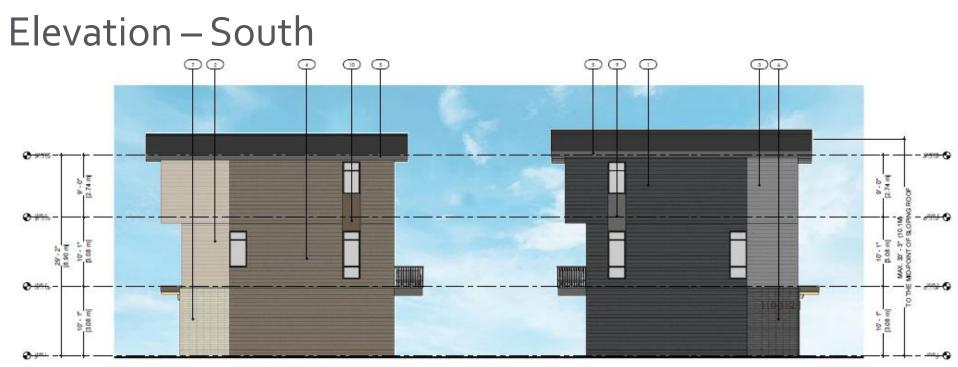


Elevation – West



Elevation – East






Elevation – North

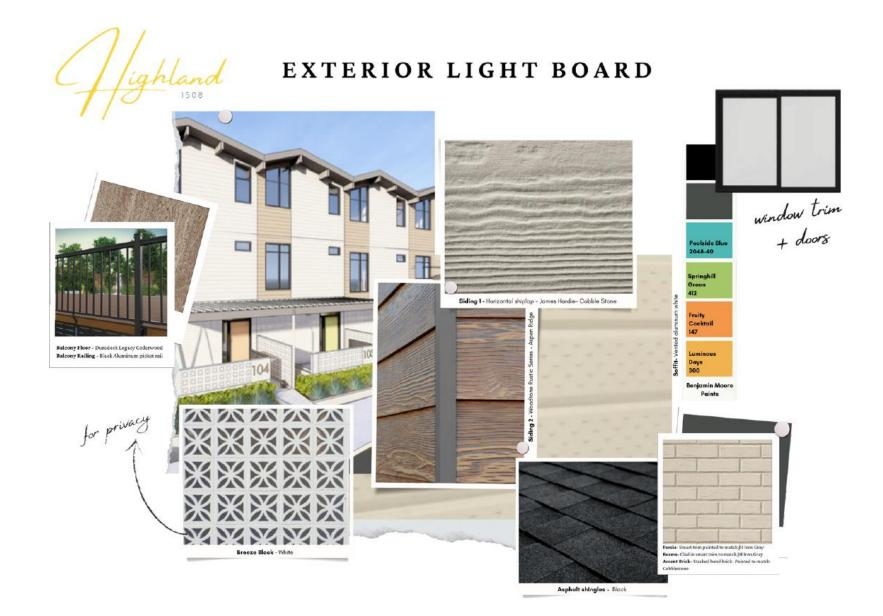


Materials Board



Asphalt shingles - Black

Materials Board



Landscape Plan



2

Retained Trees





Tree #1 - Engelmann Spruce (Picea engelmanni)

Tree #2 - Horse Chestnut (Aesculus hippocastanum)

From Clifton Rd



Intersection of Highland and Clifton



Highland Dr N



Highland Dr N



Street Context







OCP Design Guidelines

- Ground oriented entrances
- Range of architectural features
- Generous landscaped area
- Sensitive to adjacent properties



Neighbour Concerns



Parking

- Reduced number of units
- More regular size stalls then required
- Additional visitor parking

Trees

- Retained native trees in landscape area
- Exceeding total number of trees required and number of large trees required

Privacy

- Large trees placed strategically to screen adjacent properties to North
- Greater setbacks to adjacent properties to the East
- Frosted Windows
- No roof top patios



Staff Recommendation

Staff recommend support for the proposed development permit as it:

- Meets majority of OCP Design Guidelines
- Addressed neighbourhood concerns
- No variances

