



Purpose

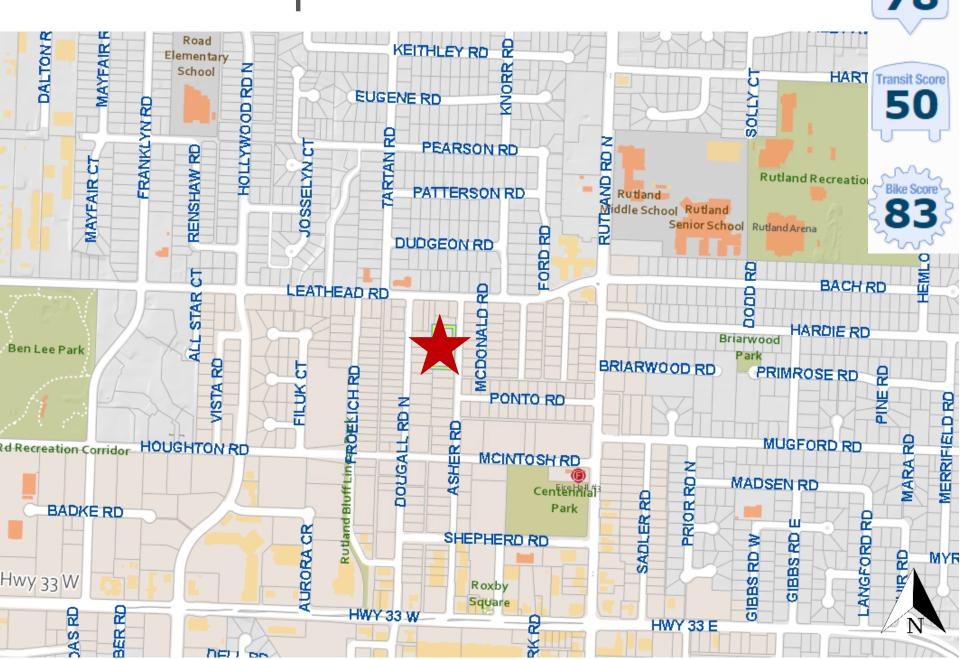
➤ To issue a Development Permit for the form and character of an apartment housing.

Development Process





Context Map



Walk Score

Subject Property Map 530 510 RDN RD DOUGALL ASHER



Technical Details

- Development Permit for a six-storey apartment building.
 - ▶ 127 units in total
 - 4 studio
 - ▶ 86 1-bedroom
 - ▶ 37 2-bedroom
 - ▶ 118 residential parking spaces
 - ▶ 18 visitor stalls
 - ▶ 104 long-term bicycle stalls
 - 20 trees in total (6 large trees)

Site Plan





Elevation – East



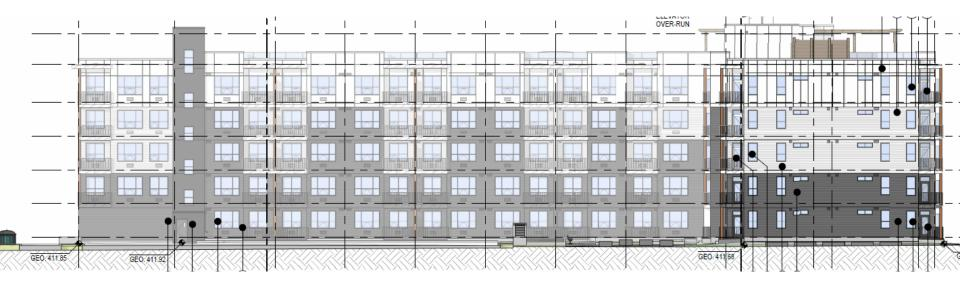
Elevation – South



Elevation – North



Elevation – West



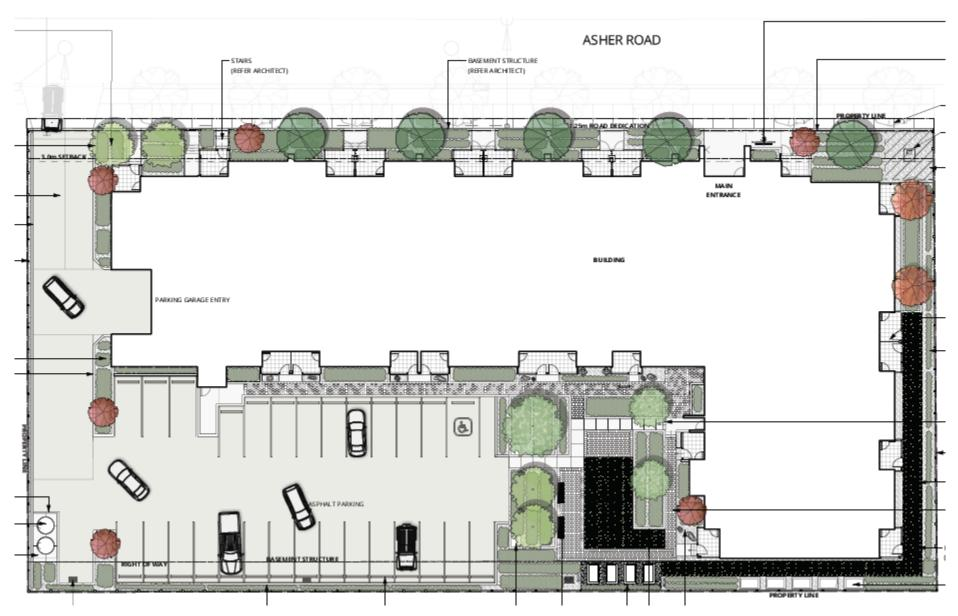
Materials Board





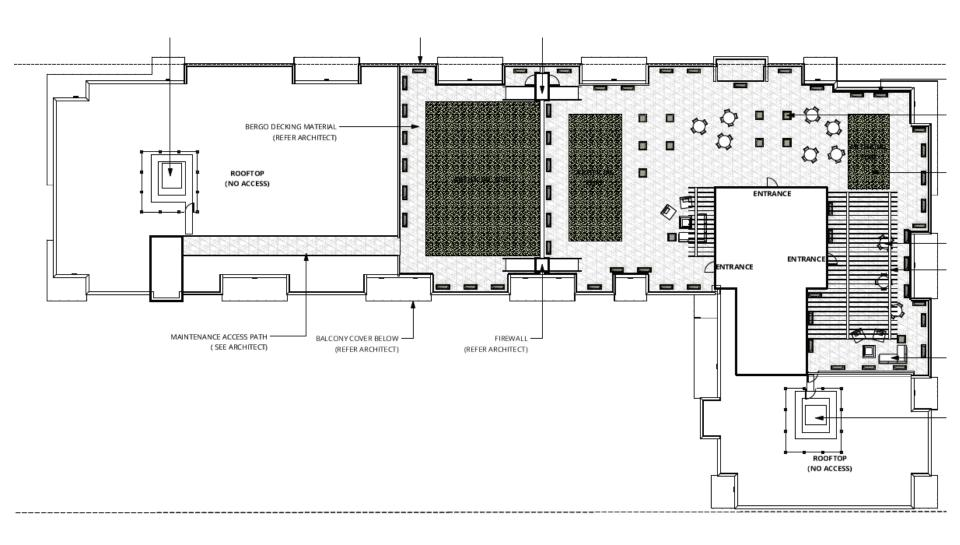
Landscape Plan





Landscape Plan - Rooftop





Rendering-SW



Rendering-SE



Rendering – W





Rendering – Rooftop





OCP Design Guidelines

- Providing lobby and main entrance clearly visible from fronting street;
- Setting building back 3.om to allow semi-private entrance at ground-level;
- Offsite parking provided away from public view;
- High-quality amenity staff;
- ► High-quality materials.



Staff Recommendation

- ➤ Staff recommend **support** for the proposed Development Permit as it:
 - ▶ Meets OCP Design Guidelines
 - ► Located in Rutland Urban Centre
 - Overall height mitigated by limiting height of sixth storey.