

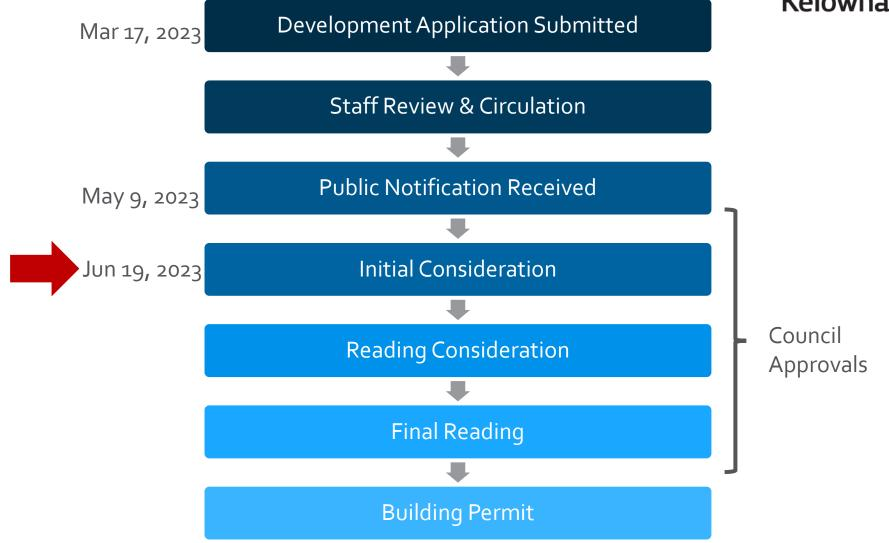


Purpose

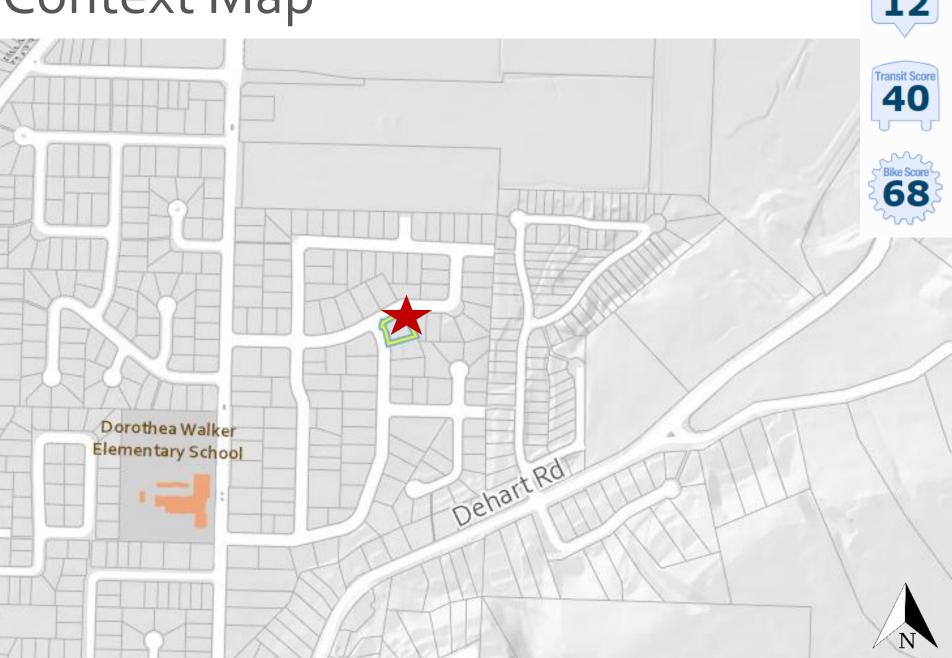
► To rezone a portion of the subject property from RU1 – Large Lot Housing to RU4 – Duplex Housing to facilitate a two lot subdivision.

Development Process





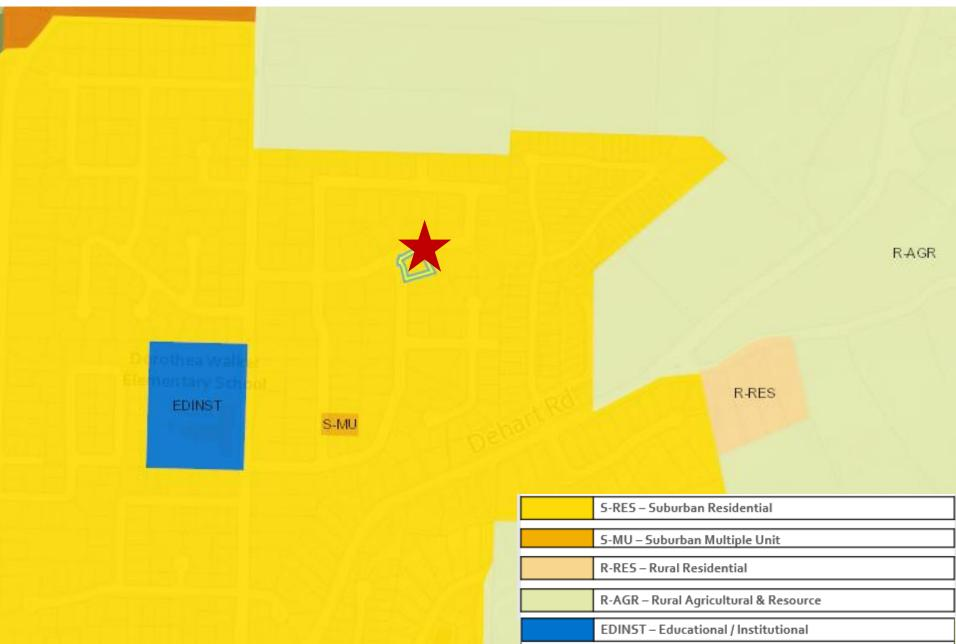
Context Map





OCP Future Land Use





Subject Property Map







Project Details

- ► S-RES Suburban Residential
- ➤ Portion of the property to remain RU1 Large Lot Housing, while the remainder of the property will be rezoned to RU4 Duplex Housing
- Close proximity to Dorothea Walker Elementary School



OCP Objectives & Policies

- ▶ Policy 7.2.1: Ground Oriented Housing
 - ► Consider a range of low-density ground-oriented housing development to improve housing diversity.



Staff Recommendation

- Staff recommend support for the proposed rezoning as it is consistent with:
 - ▶ OCP Future Land Use S-RES
 - ▶ OCP Objectives in Chapter 7 Suburban Residential
 - Ground Oriented
 - Low Density