



### Purpose

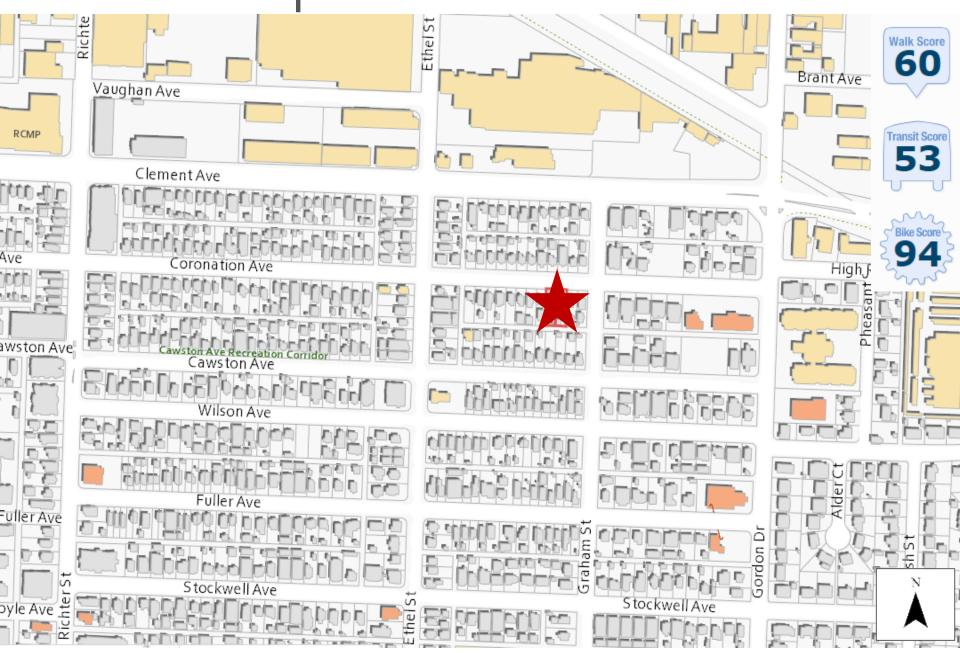
➤ To rezone the subject properties from the MF1 – Infill Housing zone to the MF2 – Townhouse Housing zone to facilitate the development of a townhouse development.

### **Development Process**

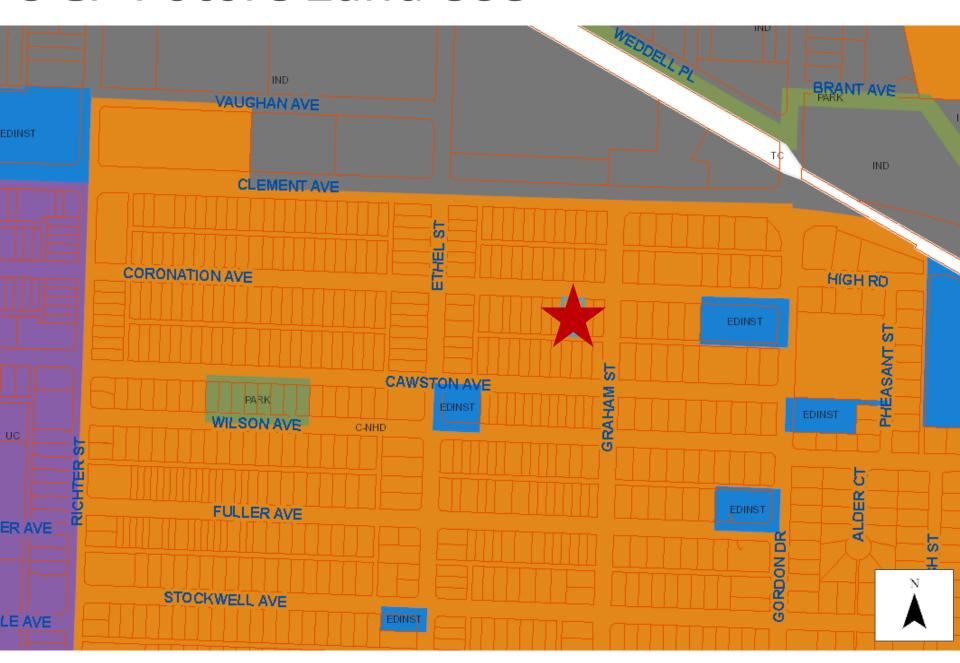





Context Map



### **OCP Future Land Use**



# Subject Property Map

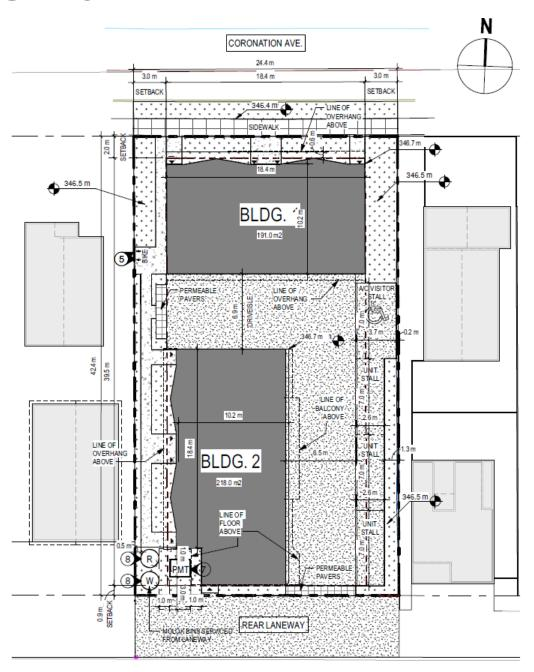




## Project Details

- ▶ Townhouse Housing
  - ▶ 8 two-bedroom units
  - ▶ 1 bachelor unit
  - ▶ 3 storeys in height
- Access to individual garages provided from rear laneway

#### **Draft Site Plan**





## OCP Objectives & Policies

- ► Policy 5.3.1 Ground Oriented Infill
  - ► Encourage gentle densification in the form of groundoriented residential uses
- ► Policy 5.3.2 Transition from Transit Supportive Corridors
  - Provide a transition area allowing for 3-4 storeys in height serving as a transition from Transit Supportive Corridors to lower density residential areas
- ► Policy 5.11.1 Diverse Housing Forms
  - ► Encourage a diverse mix of low and medium density housing forms in the Core Area



#### Staff Recommendation

- ➤ Staff recommend **support** for the proposed rezoning:
  - Future Land Use Designation: Core Area Neighbourhood
  - ▶ OCP Policies:
    - Policy 5.3.1 Ground-Oriented Infill
    - Policy 5.3.2 Transition from Transit Supportive Corridors
    - ▶ Policy 5.11.1 Diverse Housing Forms