

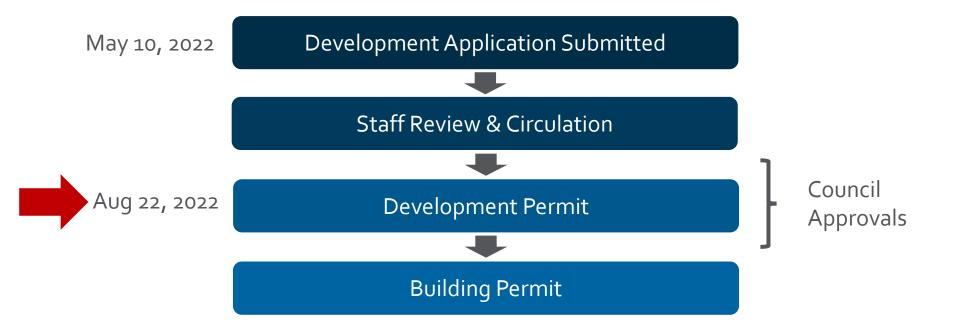


Proposal

➤ To issue the Development Permit for the form and character of a new multiple dwelling housing development.

Development Process

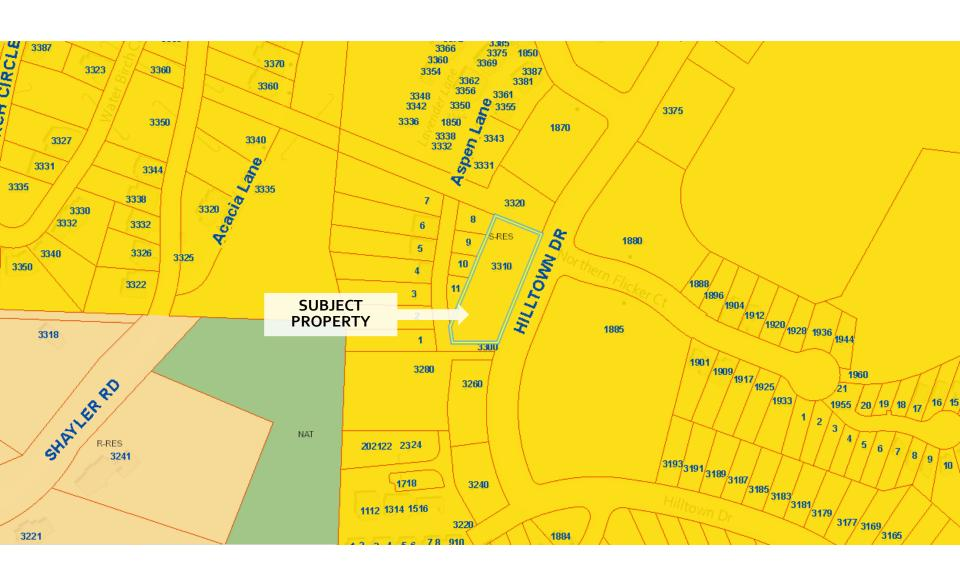





Context Map



OCP Future Land Use



Subject Property Map

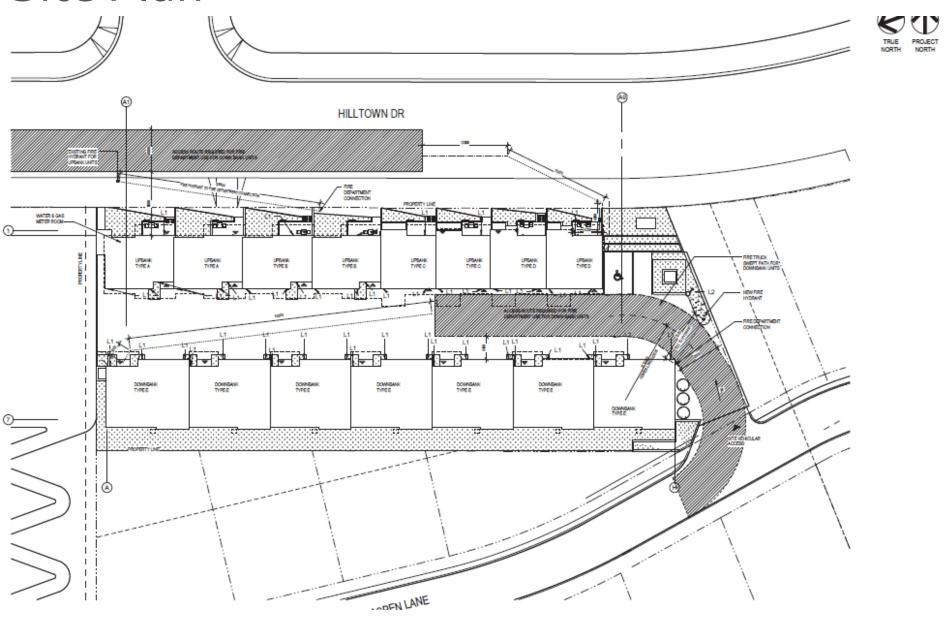




Project Details

- ► The subject property is a 0.73-acre site along Hilltown Drive.
- ► The project includes 15 3-bedroom units.
 - ▶ Units broken up into two blocks:
 - 7 located on the top of the slope
 - ▶ 8 ground-oriented units along Hilltown Drive.
- ► The height and massing steps down towards the round to create a strong streescape.

Site Plan



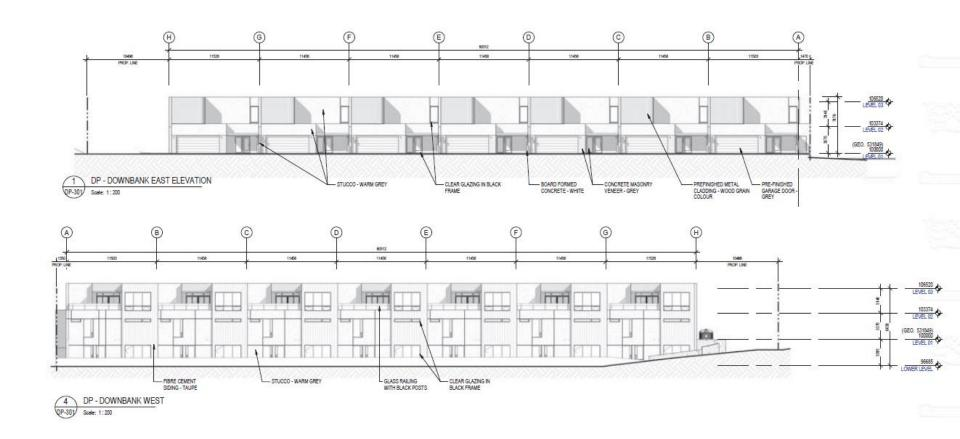
City of **Kelowna**

West & East Elevations - Upbank



City of Kelowna

West & East Elevations - Downbank



Conceptual Rendering



UPBANK UNITS - SOUTHWEST SIDE



DOWNBANK UNITS - NORTHWEST SIDE



UPBANK UNITS - SOUTHWEST SIDE



DOWNBANK UNITS - SOUTHWEST SIDE

Conceptual Rendering



UPBANK AND DOWNBANK UNITS - ASPHALT ROADWAY EAST SIDE



UPBANK UNITS - NORTHWEST SIDE

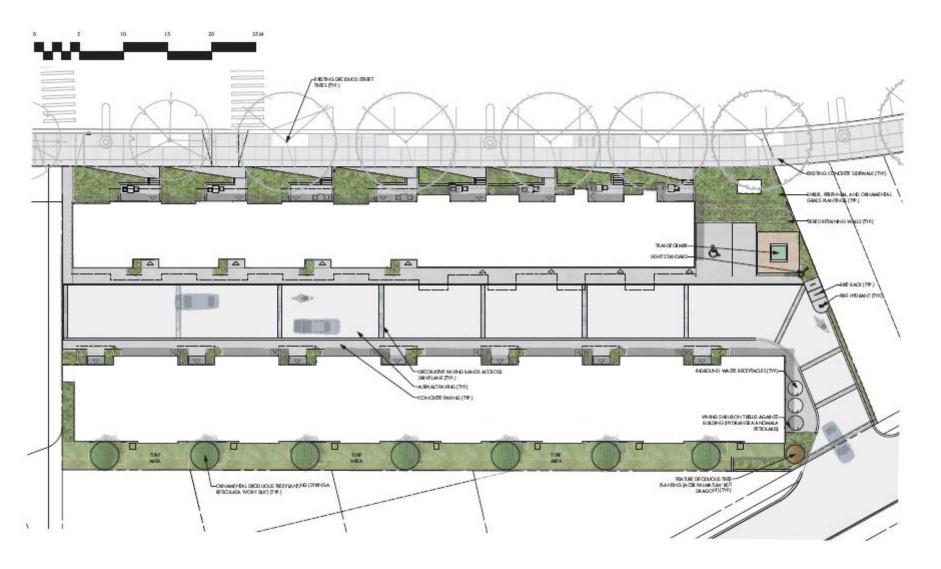


UPBANK UNITS - NORTHEAST SIDE



DOWNBANK UNITS - SOUTHEAST SIDE

Landscape Plan





Staff Recommendation

- ➤ Staff recommend **support** of the proposed development:
 - Consistent with Area Structure Plan
 - ▶ Meets the majority Form and Character Guidelines
 - Consistent with the surrounding neighbourhood uses



Conclusion of Staff Remarks