

Z20-0096 1870 Treetop Road

Rezoning Application





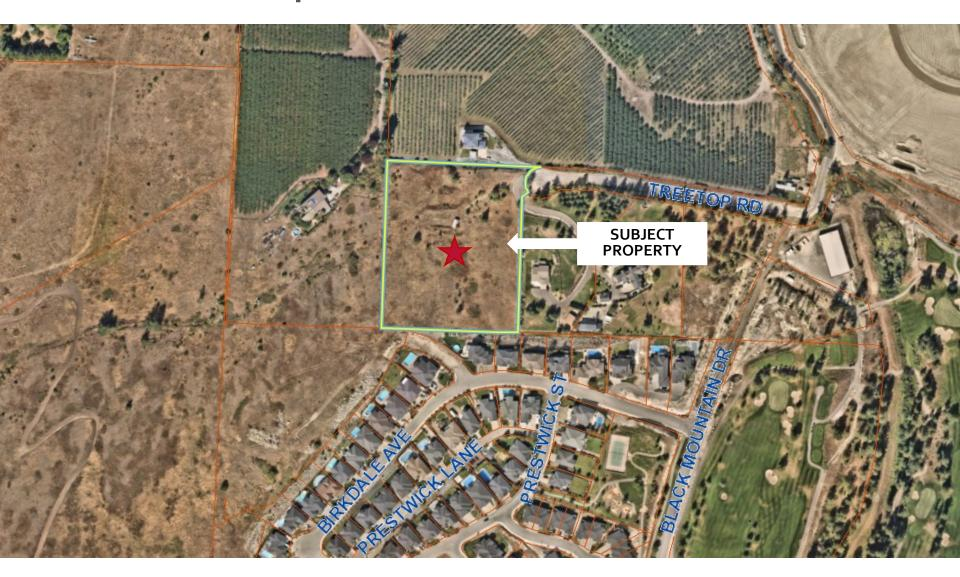
Proposal

➤ To rezone the subject property from A1 — Agriculture 1 to RU1h — Large Lot Housing (Hillside Area) to facilitate a 17-lot subdivision.

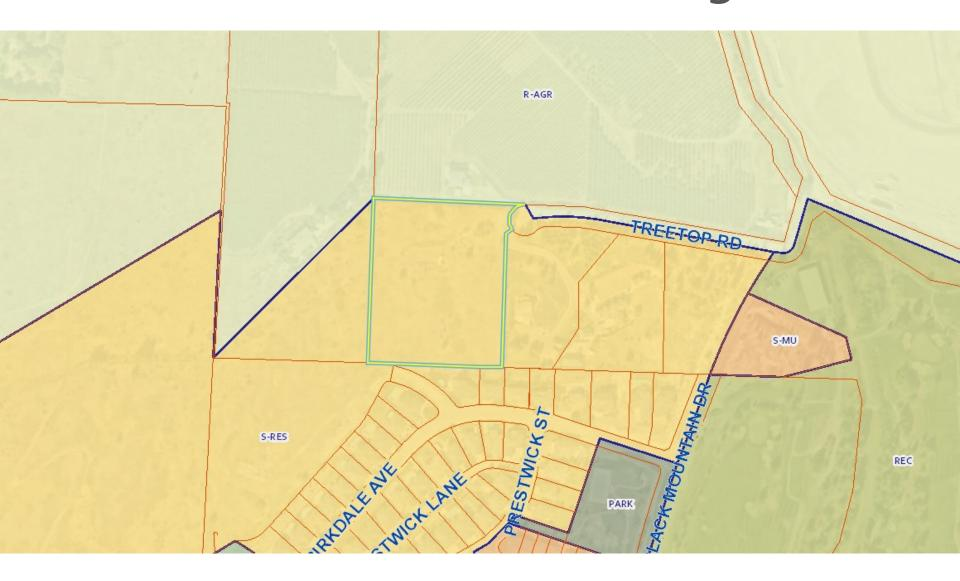
Development Process



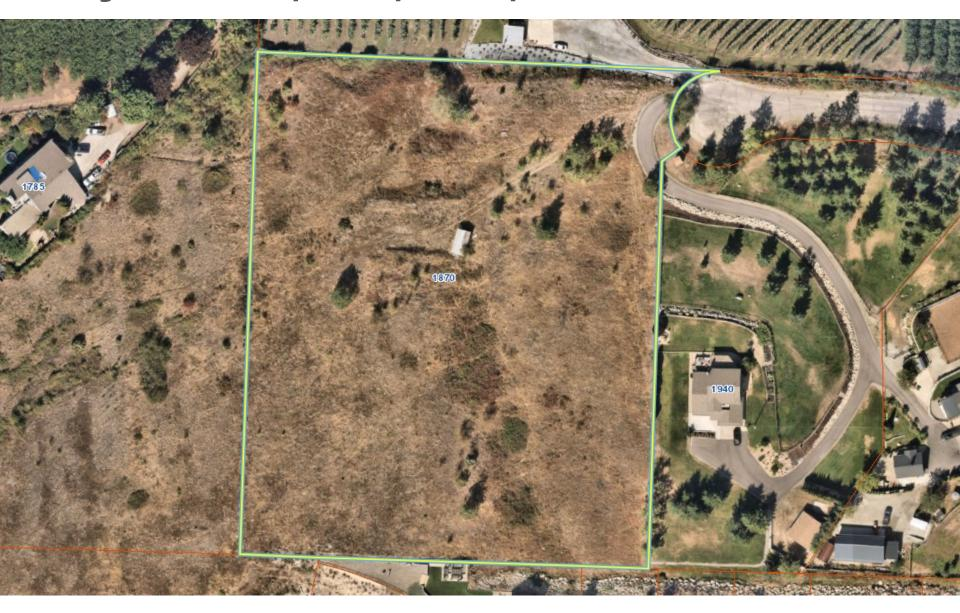
Context Map



OCP Future Land Use / Zoning



Subject Property Map

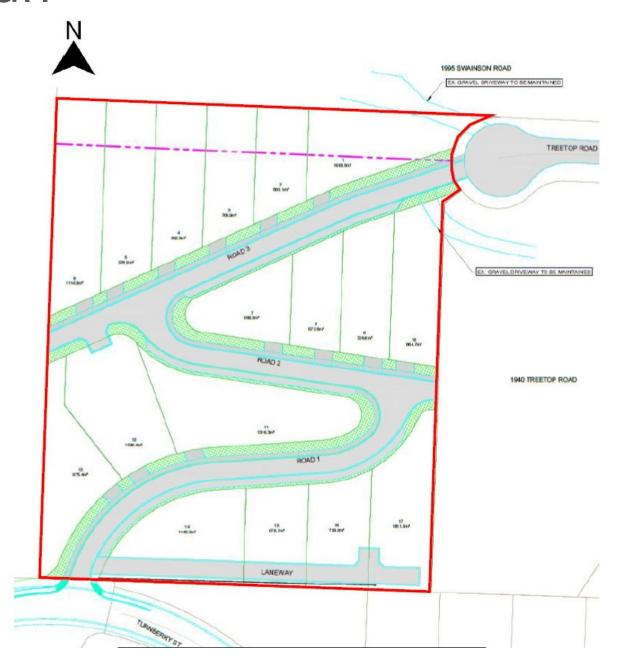




Project/technical details

- ▶ Proposed rezoning to RU1h Large Lot Housing (Hillside Area)
- ▶ All lots meet the depth, width and size of the RU1h zone.
 - ► The final adoption of the zone is subsequent to the issuance of a PLR by the Approving Officer.
- ► The subdivision offers an important connection between Treetop Road and Turnberry Street.

Site Plan





Development Policy

- ► Meets the intent of Official Community Plan Policies including:
 - Ground-Oriented Housing
 - ► Consistent with S-RES Future Land Use Designation.



Staff Recommendation

- Staff recommend **support** of the proposed rezoning to facilitate a 17-lot subdivision.
- ► Meets the intent of the Official Community Plan and the S-RES Designation.



Conclusion of Staff Remarks