



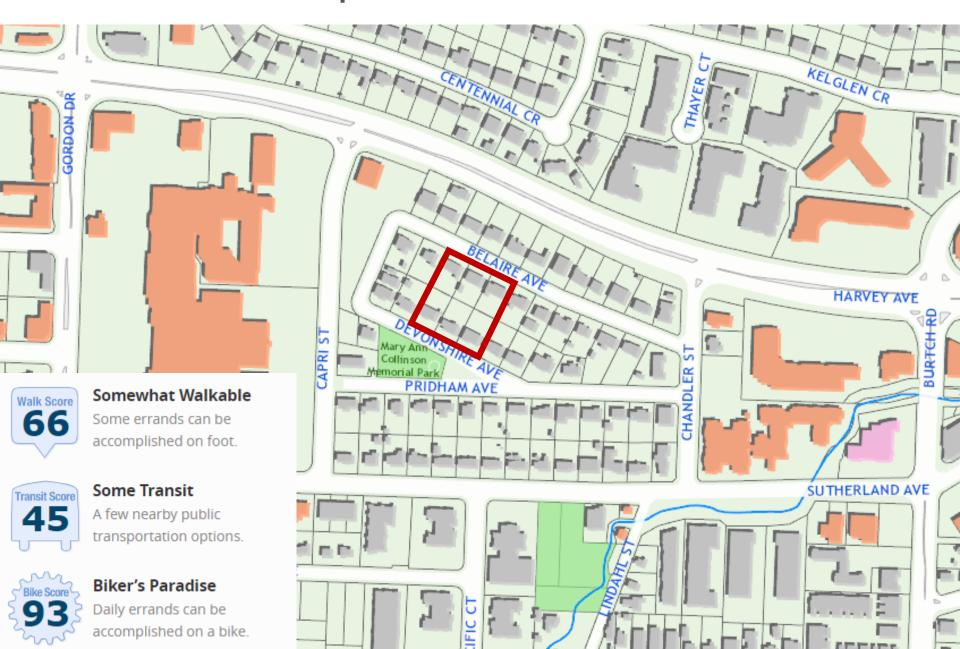


➤ To consider an application to rezone the subject property from the RU6 – Two Dwelling Housing zone to the RM5 – Medium Density Multiple Housing zone to facilitate the development of multiple dwelling housing.

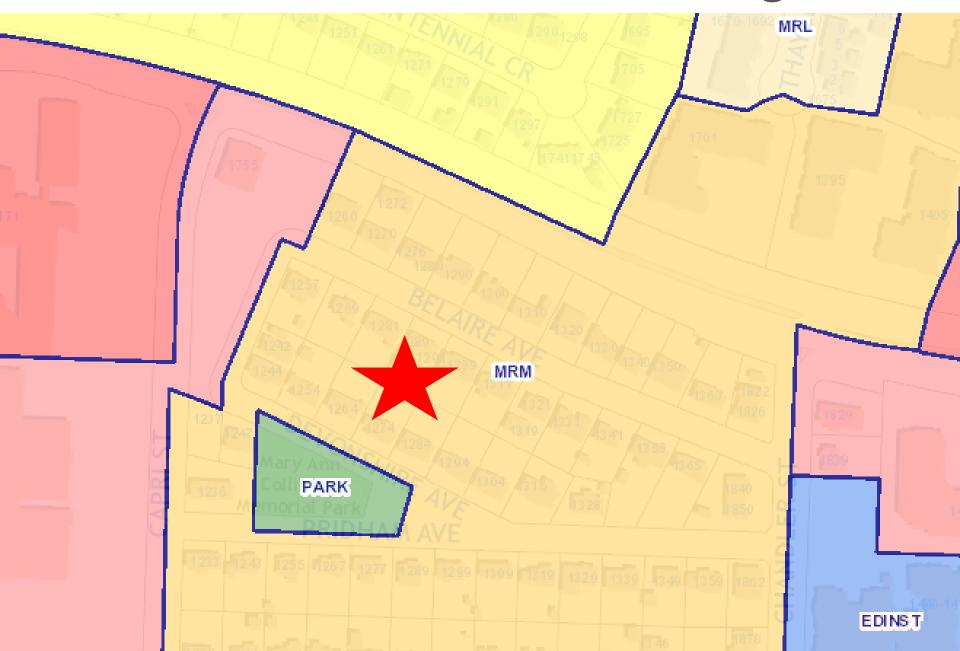
Development Process



Context Map



OCP Future Land Use / Zoning

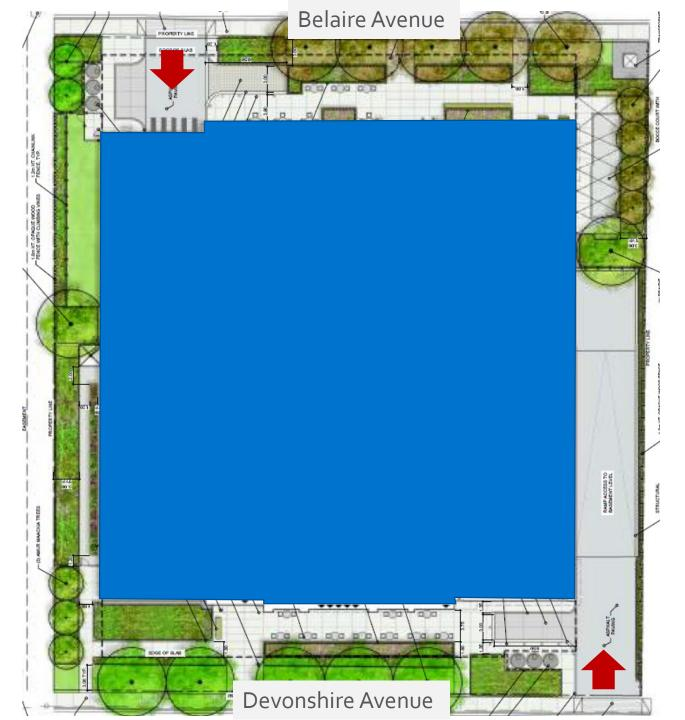


Subject Property Map



Site Plan





Proposed Rendering



View from Belaire Avenue

Proposed Rendering



View from Devonshire Avenue



Development policy

- Meets the intent of Official Community Plan Urban Infill Policies:
 - ▶ 5.2.4 Complete Communities
 - ► 5.3.2 Compact Urban Form
 - ► 5.3.11 Housing Mix
- Consistent with the Future Land Use → MRM Multiple Unit Residential (Medium Density)

Staff Recommendation



- ► **Support** of the proposed Rezoning:
 - Meets many objectives in the OCP
- ► Recommend the bylaw be forwarded to Public Hearing for further consideration.



Conclusion of Staff Remarks