



Proposal

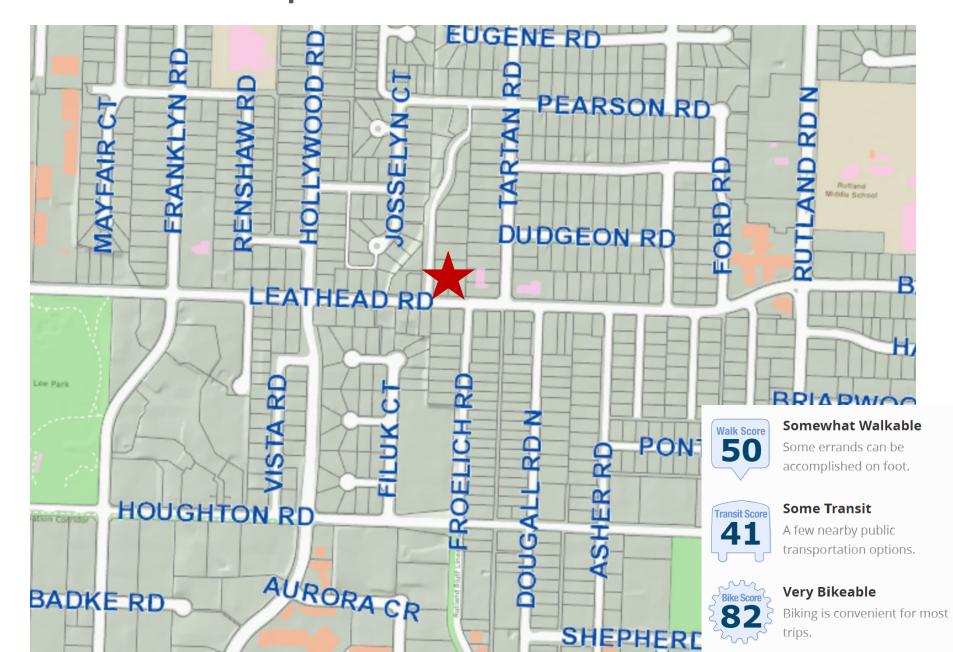
➤ To rezone the subject property and to amend the Official Community Plan to change the future land use designation of the subject property to facilitate a multiple dwelling housing development.

Development Process

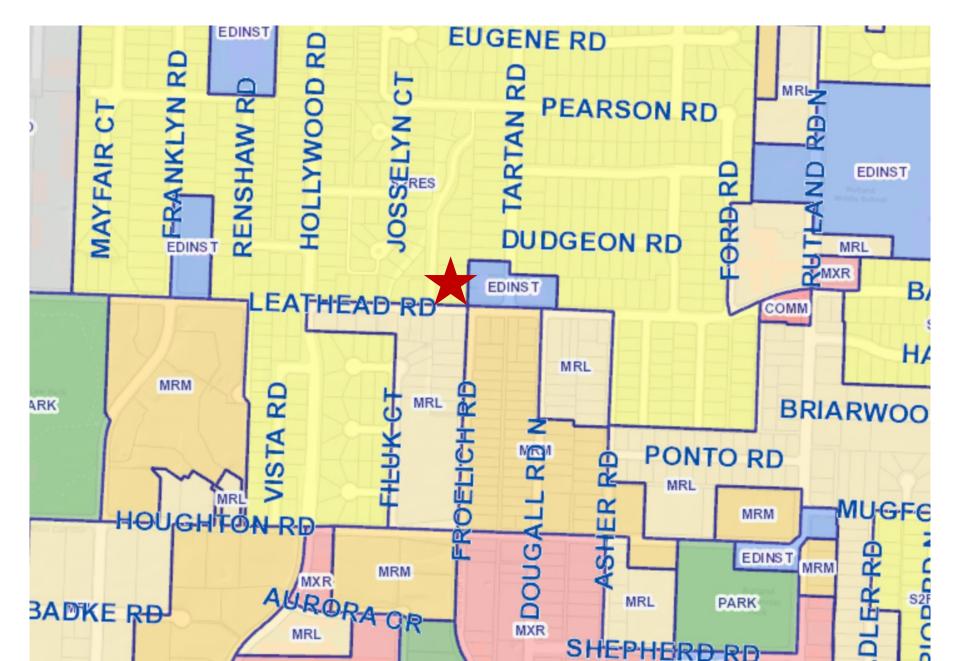




Context Map



Future Land Use



Subject Property Map



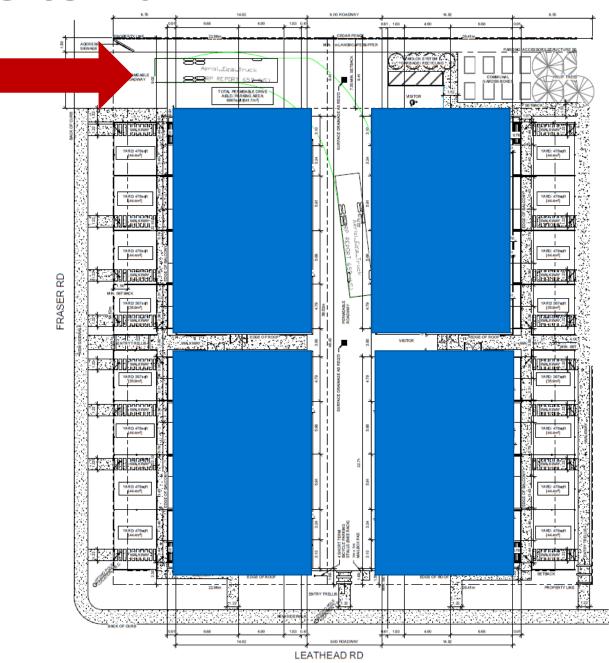


Project Details

- ► Multiple dwelling housing development
 - ▶ 16 units
 - Within four separate buildings
 - ► Four 2 bedroom units
 - ▶ Twelve 3 bedrooms units
 - ► Centre drive aisle
 - Garage parking
 - Ground-oriented entry

Draft Site Plan





Draft Rendering





Development Policy

- ▶ Official Community Plan
 - Application includes an OCP amendment (S2RES -> MRL)
 - ▶ OCP Policies:
 - Housing Mix
 - Address Housing Needs of All Residents
 - Ground Oriented Housing
- ▶ Location
 - Arterial Road (Leathead Road)
 - Public transit options
 - ▶ Near schools, parks and commercial areas



Staff Recommendation

- Staff recommend support for the Rezoning and OCP Amendment Applications
 - Supported by policies in the OCP
 - Located on an arterial road
 - Near urban amenities
- Recommend the Bylaws be forwarded to a Public Hearing



Conclusion of Staff Remarks