



### Proposal

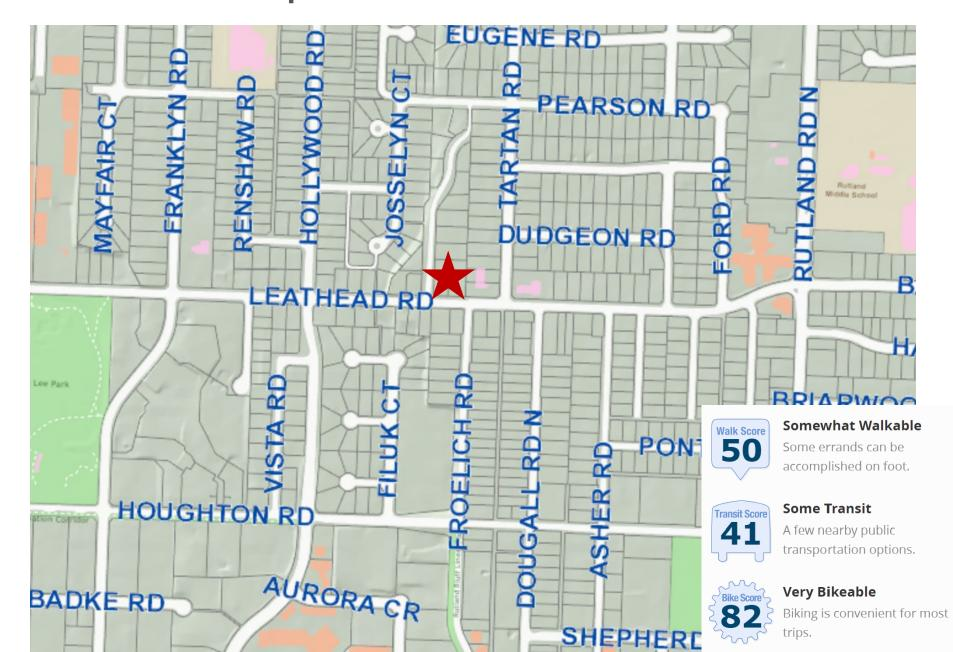
➤ To rezone the subject property and to amend the Official Community Plan to change the future land use designation of the subject property to facilitate a multiple dwelling housing development.

#### Development Process

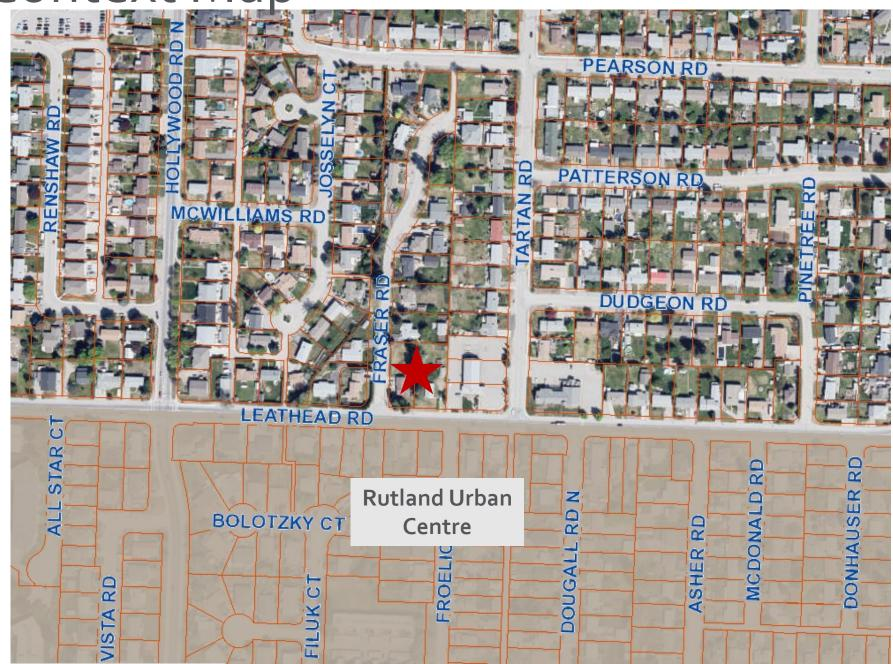




## Context Map



Context Map



#### Future Land Use



# Subject Property Map



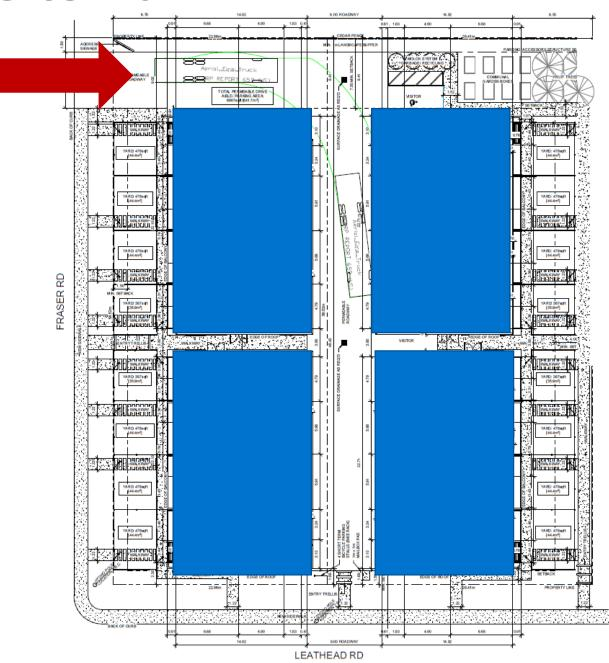


## **Project Details**

- ► Multiple dwelling housing development
  - ▶ 16 units
    - Within four separate buildings
    - ► Four 2 bedroom units
    - ▶ Twelve 3 bedrooms units
  - ► Centre drive aisle
  - Garage parking
  - Ground-oriented entry

#### Draft Site Plan





# Draft Rendering





## Development Policy

- ▶ Meets the Intent of the Official Community Plan
  - Housing Mix
  - Address Housing Needs of All Residents
  - Ground Oriented Housing
- ▶ Location
  - Arterial Road (Leathead Road)
    - ▶ Public transit options
  - ▶ Near schools, parks and commercial areas



#### Staff Recommendation

- Staff recommend support for the Rezoning and OCP Amendment Applications
  - Supported by policies in the OCP
  - Located on an arterial road
  - Near urban amenities
- Recommend the Bylaws be forwarded to a Public Hearing



## Conclusion of Staff Remarks