

DVP19-0243 595 Mugford Road

Development Variance Permit Application

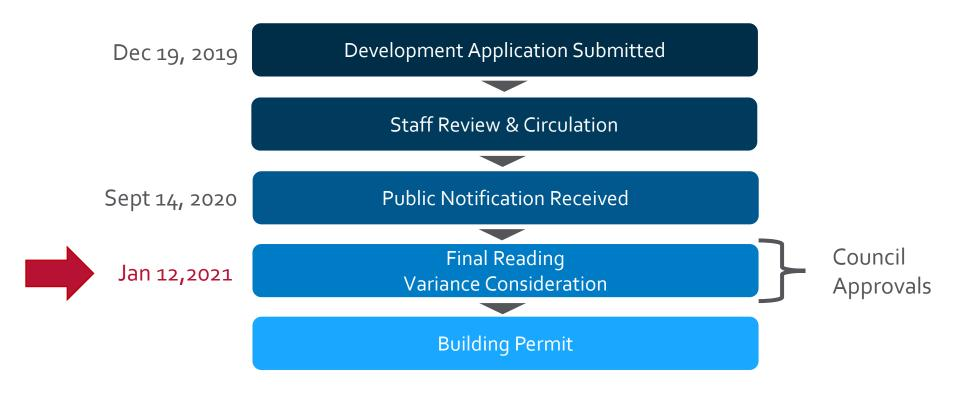




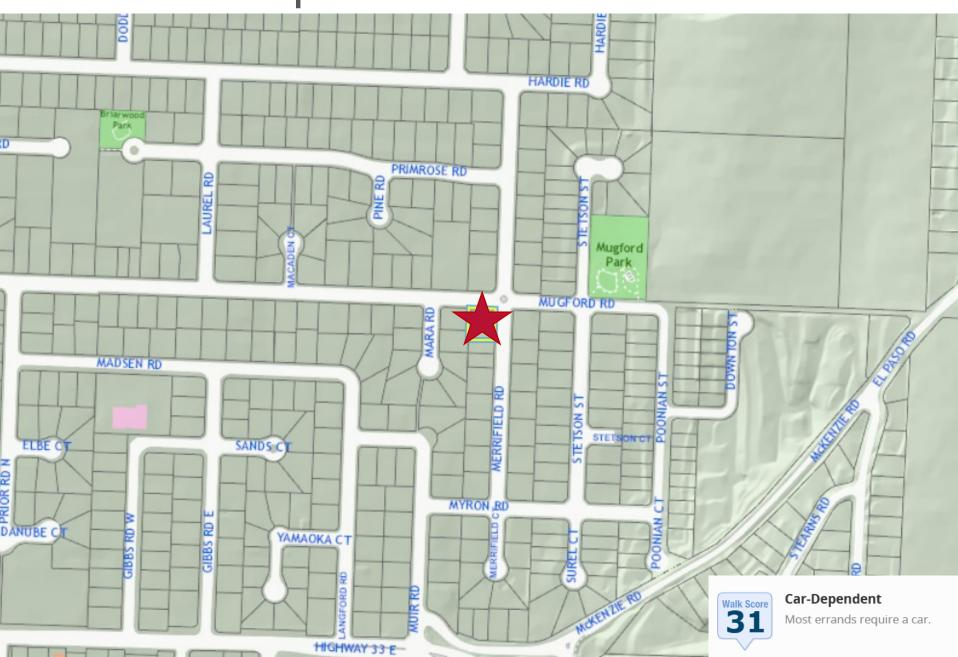
Proposal

➤ To vary lot width from 13.0 m required to 12.85 m for proposed Lot A to facilitate a 2-lot infill subdivision.

Development Process



Context Map



Subject Property Map



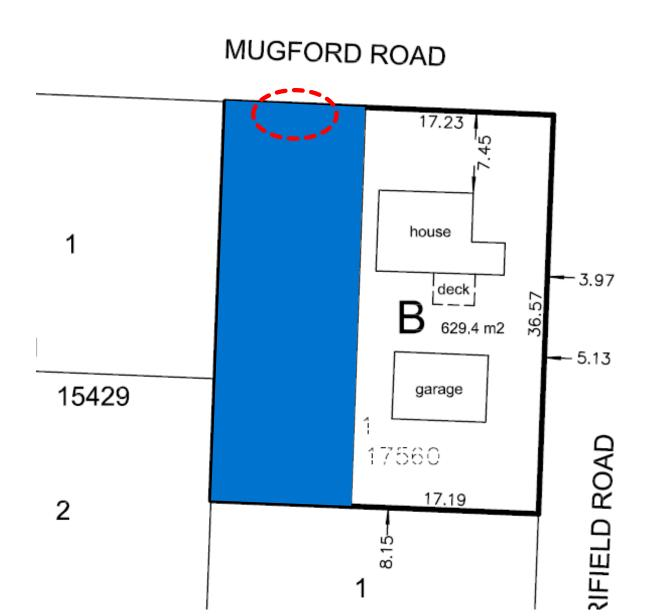
Street View Image



Street View Image



Conceptual Site Plan





Development Policy

- Meets the intent of Official Community Plan Urban Infill Policies:
 - ▶ Within Permanent Growth Boundary
 - Sensitive Infill
 - Compact Urban Form
- ► Consistent with Future Land Use of S2RES.



Staff Recommendation

- Staff recommend support for the proposed DVP application
 - ▶ Meets the intent of the Official Community Plan
 - Urban Infill Policies
 - Appropriate location for adding residential density
 - Proposed lots exceed min. area and depth requirements for RU2



Conclusion of Staff Remarks

Conceptual Site Plan

