

Z20-0028 1295 Rodondo Pl

Rezoning Application





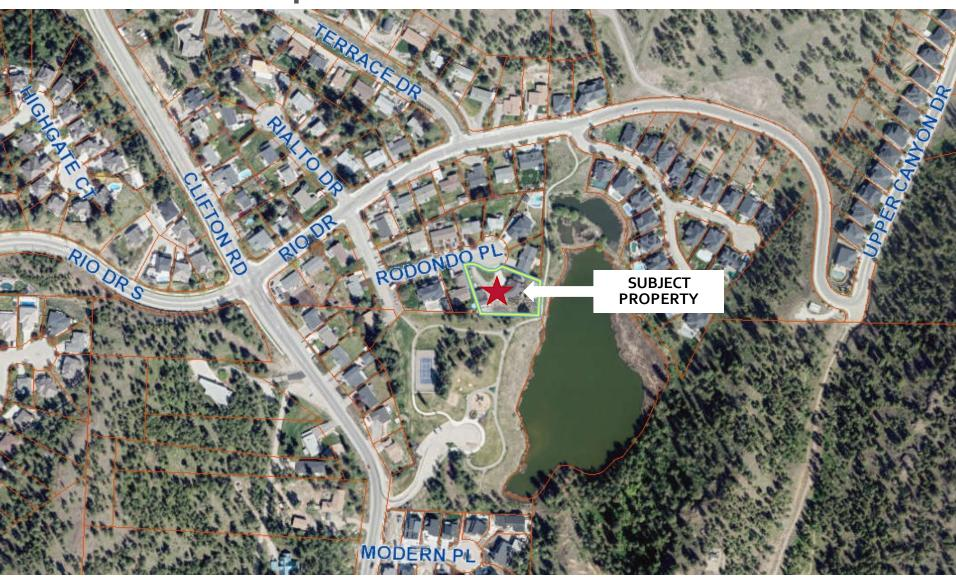
Proposal

► To rezone the subject property from RR1 – Rural Residential 1 to RU1 – Large Lot Housing and P3 – Parks and Open Space to facilitate a 2-lot subdivision.

Development Process




Context Map



OCP Future Land Use / Zoning TERRACE DR HIGHGATE SZRES RIALTODA RIODR RODONDO PL RIODRS **SUBJECT PROPERTY** PARK PARK

MODERN PL

Subject Property Map





Project/technical details

- ► Proposed rezoning will facilitate a 2-lot subdivision.
- ➤ The existing dwelling will remain and meet all setbacks, but the accessory structure will be removed.
- ▶ Both lots meet the depth, width and size of the RU1 zone.



Park dedication

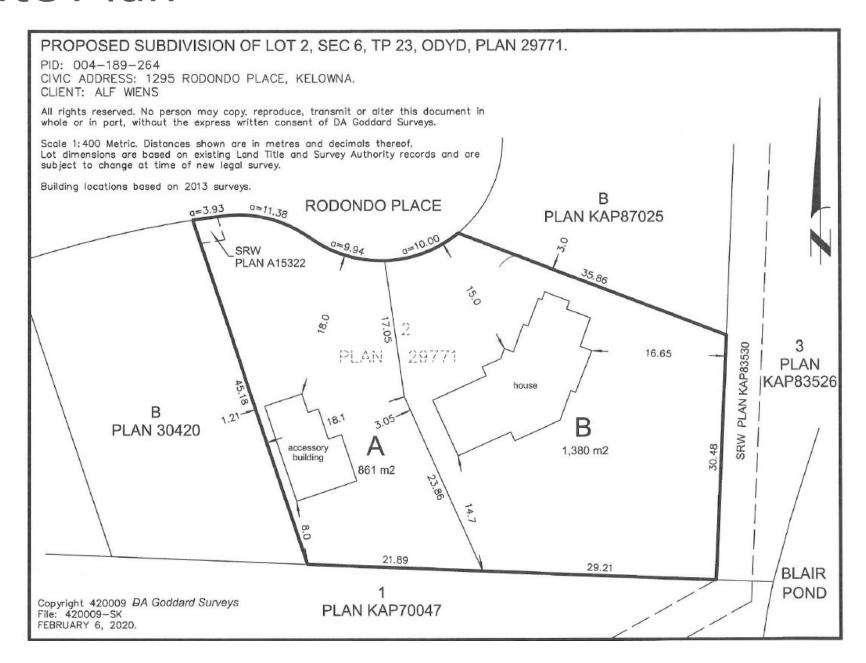
- ► The City is requiring a small corner of the lot to be dedicated to the park.
- ▶ Blair Pond Park trail needs to be setback from the riparian area of the pond.
- ▶ This dedication will be a condition of the Rezoning.



Park dedication



Site Plan





Development Policy

- ► Meets the intent of Official Community Plan Urban Infill Policies:
 - Within Permanent Growth Boundary
 - Sensitive Infill
 - ▶ Dedication of Linear Parks.
- ▶ Consistent with Zoning Bylaw no variances



Staff Recommendation

- Staff recommend support of the proposed rezoning to facilitate a 2-lot subdivision
- ► Meets the intent of the Official Community Plan
 - Urban Infill Policies
- ➤ Applicant has agreed to dedicate small portion of property to the City as part of the trail widening.
- Recommend the Bylaw be forwarded to Public Hearing



Conclusion of Staff Remarks