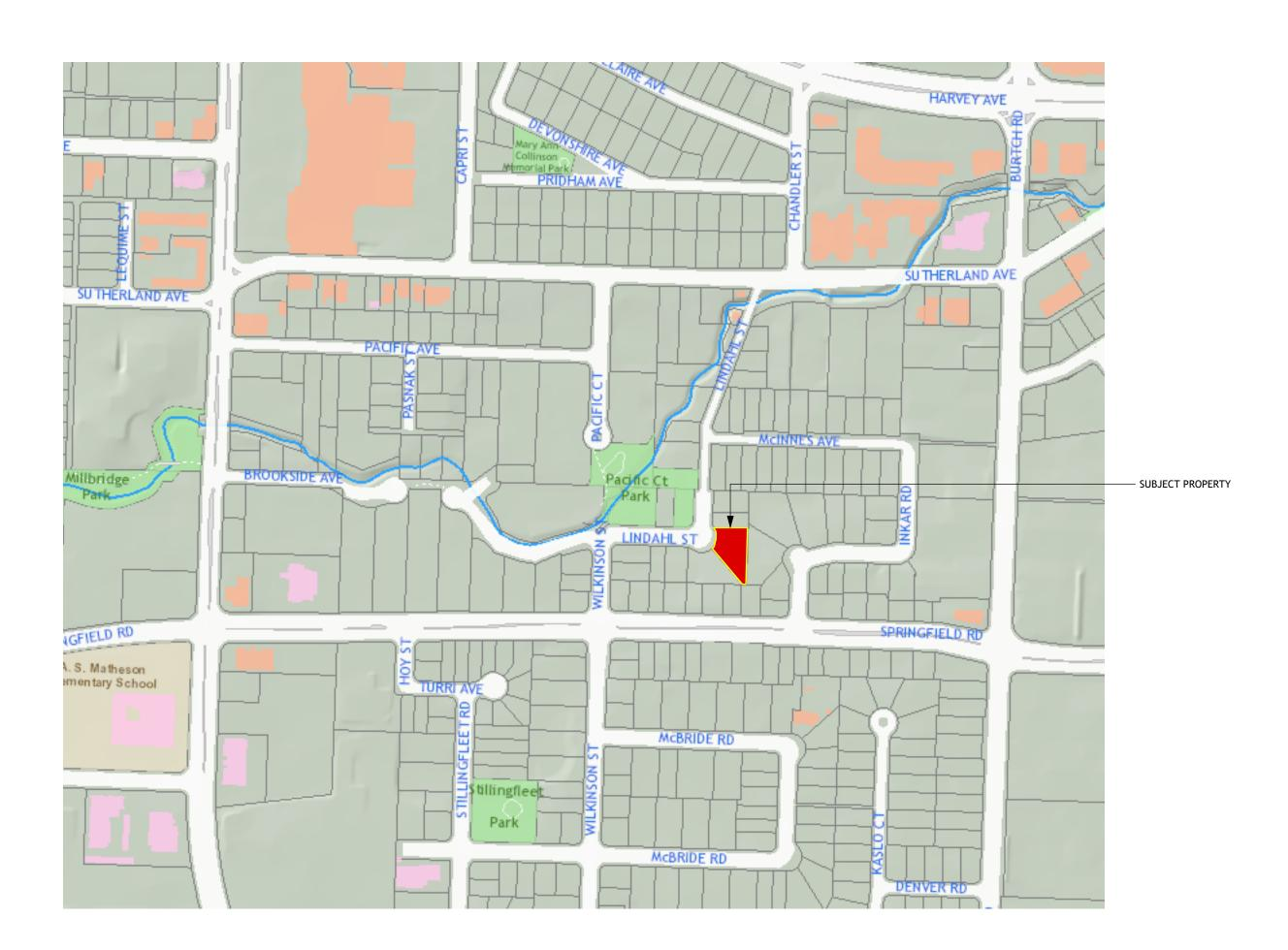
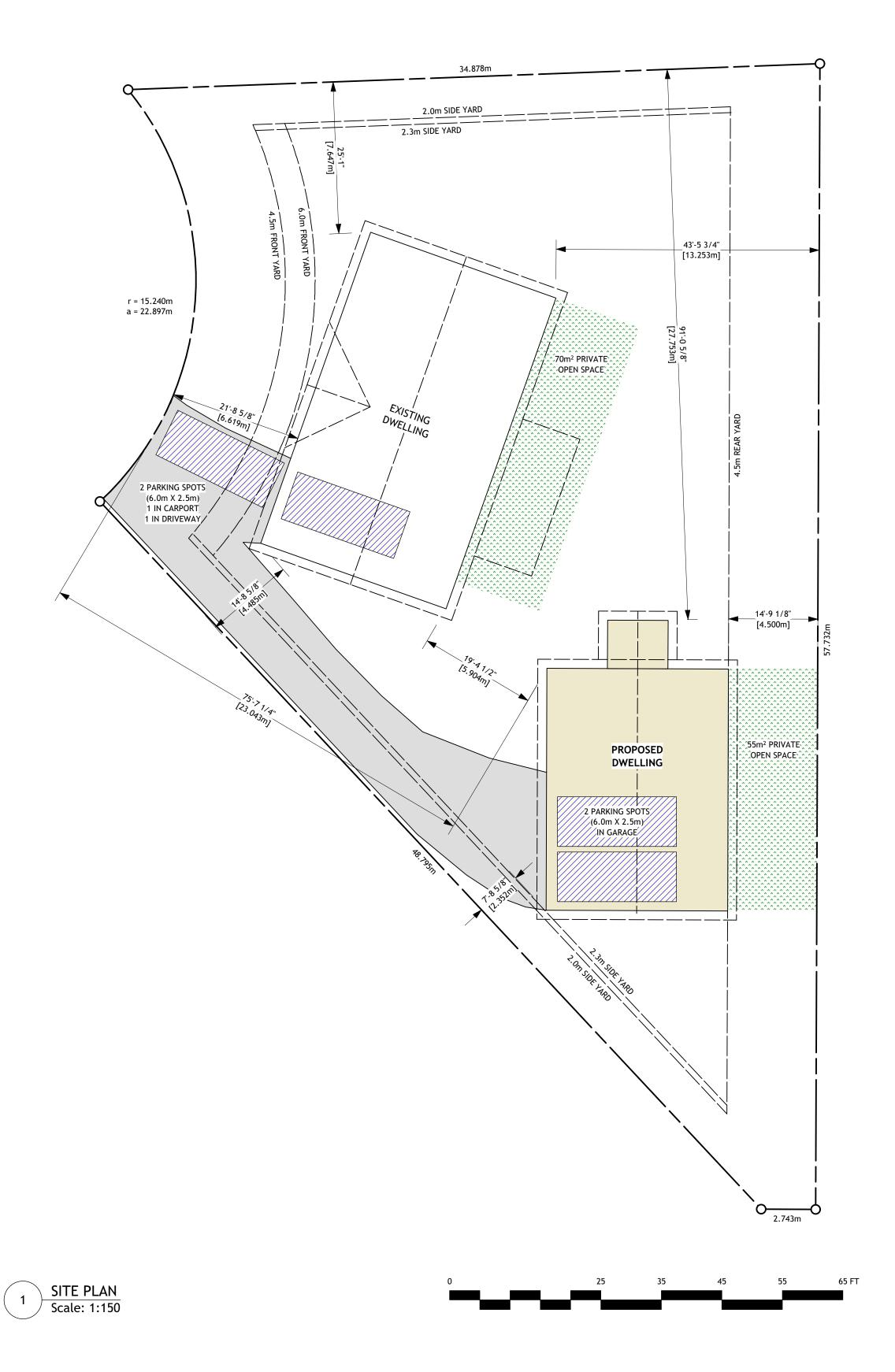
PROJECT DATA: CIVIC ADDRESS


2005 LINDAHL STREET
KELOWNA, BC V1Y 3Z7
LEGAL ADDRESS
LOT 4 PLAN KAP19208
CURRENT ZONING
RU2 MEDIUM LOT HOUSING

	PERMITTED	PROPOSED
SITE AREA	700.00m2	1395.46m2
EXISTING DWELLING FOOTPRINT AT GRADE		164.56m2
EXISTING DWELLING COVERED PATIO		19.51m2
PROPOSED DWELLING FOOTPRINT AT GRADE		118.92m2
PROPOSED DRIVEWAY & WALKWAY AREA		143.70m2
SITE COVERAGE	40.0%	21.7%
SITE COVERAGE W/ DRIVEWAY	50.0%	32.0%
DISTANCE BETWEEN BUILDINGS	4.500m	5.904m
FRONT (WEST) YARD SETBACK (GARAGE TO P.L.)	6.000m	23.043m
REAR (EAST) YARD SETBACK	4.500m	4.500m
SIDE (NORTH) YARD SETBACK	2.300m	27.753m
SIDE (SOUTH) YARD SETBACK	2.300m	2.352m










IHS DESIGN 1392 MINE HILL DRIVE KELOWNA, BC V1P 1S5 www.ihsdesign.com (250) 212-7938

THESE DRAWINGS ARE THE EXCLUSIVE PROPERTY OF IHS DESIGN AND MAY NOT BE REPRODUCED OR USED WITHOUT EXPRESSED WRITTEN PERMISSION FROM THE SAME.



REVISION	DATE	DISCRIPTION

PROJECT

RU6 DEVELOPMENT
2005 LINDAHL STREET
KELOWNA, BC V1Y 3Z7
LOT 4 PLAN KAP19208

DRAWING TITLE

SITE PLAN

MARCH 15, 2018

DRAWING NUMBER

**1** of -

1